

Objectives

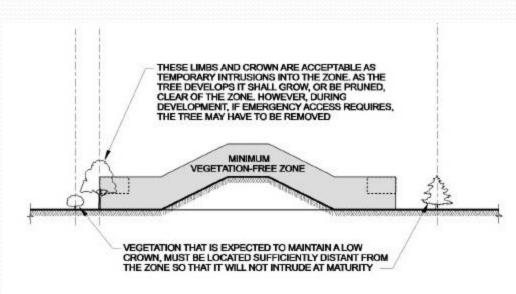
- Federal landscaping guidelines
- Community planting requests
- Vegetation examples at other DMCF sites
 - Hart-Miller Island
 - ➤ Masonville
 - Cox Creek
 - Poplar Island

Vegetation Management

- Allow proper inspection, surveillance, and monitoring of all structures and adjacent areas.
- Allow access for operations and maintenance activities.
- Prevent potential plant- and animal-induced damage to structures.
- Allow full design and discharge capability of spillways and channels.

Vegetation-Free Zone

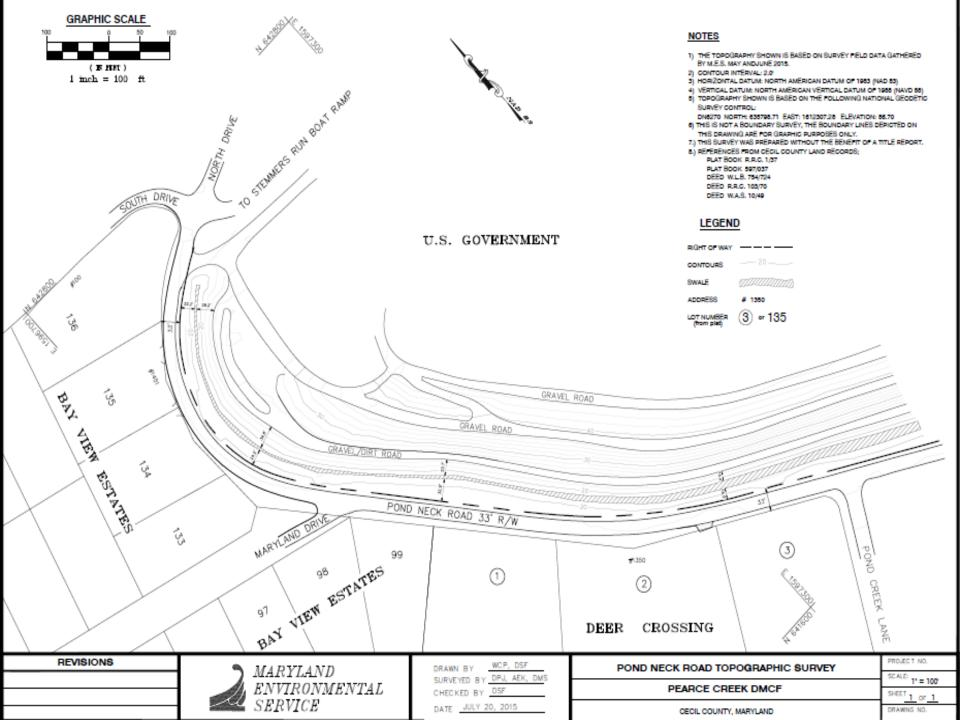
- Provides the minimum acceptable buffer between vegetation and berm structure.
- Any planted vegetation must be located a sufficient distance from the vegetation-free zone so as to not intrude upon maturity.

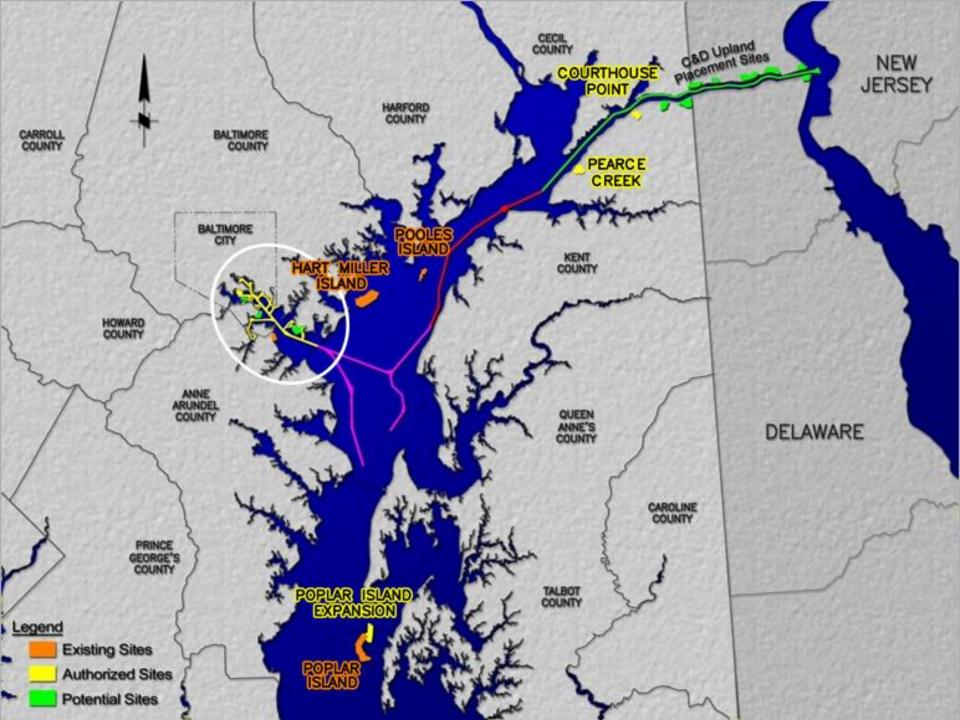


b. NEWLY PLANTED TREES AND SHRUB

NOTE: THE MIRROR IMAGE OF THIS FIGURE WOULD BE EQUALLY CORRECT, REGARDLESS OF WHICH SIDE IS THE RIVERSIDE







HART MILLER ISLAND

SEPTEMBER 14, 2013 AEROMETRIC





Hart-Miller Island DMCF




North Cell – Top of Berm



North Cell - Outside of Berm

Masonville DMCF



Masonville DMCF



Top of Dike



Bottom of Dike



Cox Creek DMCF







Poplar Island

Newly Planted Berm Vegetation Mature Berm Vegetation





Questions?